







## **Change Log**

**Table 1: Change Log** 

Date	Description	
N/A	Added change log.	
N/A	Added page numbers	
N/A	Added definitions for 'fishing' and 'fishing trip' in <u>Defining Fishing Trip Activity That Requires</u> an eVTR.	
N/A	Added language seeking to clarify "reporting period" and "submission deadline" in <a href="eVTR">eVTR</a> <a href="Requirements">Requirements</a> by Vessel Permit Type.	
N/A	Added Squid\Mackerel\Butterfish to listing of permits that are required to submit their eVTR's on a weekly basis in <a href="eVTR Requirements by Vessel Permit Type">eVTR Requirements by Vessel Permit Type</a> .	
N/A	Changed 'Multiple Chart Area Trips' to 'Multiple Chart Area Fished Trips'	
1 Jan 2015	Modified 'Multiple Chart Area Fished Trips' to reflect that the chart area is now determined by haul back location. <sup>2</sup>	
N/A	# of Crew: Added text "If you intend to fish under a RSA\EFP for any portion of a trip you must check the RSA\EFP box." <sup>3</sup>	
N/A	# of Crew: Added "If you have an Observer onboard do not include them in the crew count."	
1 Jan 2015	Removed codes LLO and CAR. Added codes OTT, DTC & DTS in Table 4: Trawl Gear Codes	
1 Jan 2015	Mesh/ Ring Size: Add "mesh size" to the sentence "If more than one mesh/ring size was used in a haul (for example, multiple mesh sizes in a string of gillnets), enter the average per haul." So that it reads: "If more than one mesh/ring size was used in a haul (for example, multiple mesh sizes in a string of gillnets), enter the average mesh size per haul."	
1 Jan 2015	Tow/Soak Time — Removed "total estimated" from sentence "Enter the total estimated amount of time fishing (hours and minutes)." So that it now reads: "Enter the amount of time fishing (hours and minutes)."	
1 Jan 2015	Fishing Effort Information by Gear Type Tables: Added "(Hours: Minutes)" to Tow\Soak Time for all gear.	
1 Jan 2015	Species Codes Table: Removed codes SKATE, SKATEW, SKSMALL and SKLARGE. <u>Table 26:</u> <u>Species Codes for Skates</u>	

Page 2 of 48 Last Modified on: 10/15/2021

Obsolete heading names
 Heading name subsequently changed to How to Report When You Fish in More than One Chart Area

This Change Log entry is obsolete (noted 10/01/2020); RSA is no longer relevant.

Date	Description	
1 Jan 2015	Broke out single question regarding 'No Effort' trips into three separate questions <sup>4</sup> .	
1 Jan 2015	Question 3 – We no longer require the reason for terminating a trip aside from writing 'No Effort' on the lower portion of the eVTR <sup>5</sup> .	
N/A	Added a separate question and answer for "Do I have to give my eVTR serial number to the dealer(s) that I sold my catch to?"	
17 Apr 2017	Added codes for Hermit and Lady crabs to <u>Table 33: Species Codes for Shellfish</u> .	
17 Apr 2017	Added codes in <u>Table 26: Species Codes for Skates</u> for skates heads and racks. These codes apply to all skate species.	
28 Jun 2017	Species added to Species Tables.	
21 Sep 2017	Forage species added to Species Tables.	
21 Sep 2017	Added TTS gear code to <u>Table 4: Trawl Gear Codes</u>	
23 Feb 2018	Added 'Recreational' to # of Anglers and # of Crew guidance	
23 Feb 2018	Table 16: Fishing Effort Information by Gear Type = Rod & Reel / Handline, changed "Number of hooks per line" to "Average number of hooks per line"	
12 Mar 2018	Row added to <u>eVTR Requirements by Vessel Permit Type</u> describing the new Party & Charter reporting requirements.	
4 May 2018	Added 21 additional species to the Species Codes Tables at the request of Matt Seeley with the MAFMC.	
4 May 2018	Offloading Port or Landing Port – Removed redundant text	
4 May 2018	<u>Discarded</u> – Added note instructing that when reporting lobster discards only those lobsters that are dead should be annotated under discards.	
4 Nov 2019	Amended hyperlink and text in the cover page.	
4 Nov 2019	Nov 2019 Turtles category amended to Sea Turtles in <u>Table 35: Species Codes for Sea Turtles</u> .	
4 Nov 2019	Added 2 RAY species under Other category in <u>Table 32: Species Codes for Other</u>	
12 Nov 2019	Added Jonah Crab Claws to <u>Table 33: Species Codes for Shellfish</u>	
21 Nov 2019	Reformatted table, added OBP Gear Code to <u>Table 4: Trawl Gear Codes</u> .	

Obsolete
 Question has since changed
 Obsolete

Date	Description	
21 Nov 2019	Split out Longfin Squid and Butterfish Permit Types in <u>Table 2: eVTR Requirements by Vessel Permit Type</u> .	
10 Dec 2019	Amended date in cover page	
10 Dec 2019	Added Fish Online option for ordering eVTRs <sup>7</sup>	
07 Jan 2020	Converted document format	
21 Jan 2020	Fixed in-text references to range of Gear Types Tables	
16 Jul 2020	Fixed Dredge gear code DSC to be DREDGE, SCALLOP, STANDARD W/CHAIN MAT in <u>Table 5:</u> <u>Dredge Gear Codes</u> .	
25 Aug 2021	Changed "Herring Carrier Vessel" to "Carrier Vessel" in No eVTR Required.	
25 Aug 2021	Changed "WHELK, CANNELED" to "WHELK, CHANNELED" in <u>Table 33: Species Codes for Shellfish</u>	
15 Oct 2021	Revised content of entire guide to reflect electronic-reporting-only content.	

Last Modified on: 10/15/2021 Page 4 of 48

<sup>&</sup>lt;sup>7</sup> Obsolete

## Contents

Overview	9
eVTR Requirements by Vessel Permit Type	9
Defining Fishing Trip Activity That Requires an eVTR	9
Reporting Under Specific Circumstances	10
No Fish Caught or No Fish Onboard	10
No eVTR Required	10
When to Complete and Submit More Than One eVTR Effort	10
How to Report When You Fish in More than One Chart Area	11
Protected Species	11
Privacy Act Statement	12
Filling Out the eVTR	13
eVTR Fields	13
Vessel Name, USCG Documentation or State Registration, NMFS Vessel Permit Number	13
Date and Time Sailed	
Date and Time Landed	13
Trip Type	14
# of Crew	14
# of Anglers	14
Gear Code	14
Mesh/ Ring Size	17
Gear Quantity	18
Gear Size	18
Fishing Depth	18
Number of Hauls	18
Chart Area	18
Latitude	19
Longitude	19
Tow/Soak Time	20
Species Code	25
Kept	25
Discarded	
Dealer Information	26
Date Sold	
Offloading Port or Landing Port	
Species Codes By Category	
Frequently Asked Questions (FAQs)	
Chart Areas	39

# **List of Figures**

Figure 1: Gulf of Maine Chart Areas	40
Figure 2: Georges Bank Chart Areas	
Figure 3: Southern New England Chart Areas	42
Figure 4: Mid-Atlantic Chart Areas	
Figure 5: Massachusetts Bay and Cape Cod Bay Chart Areas	
Figure 6: Rhode Island Sound Cape Cod and Islands Chart Areas	
Figure 7: Long Island Sound and New York Chart Areas	46
Figure 8: Cape Hatteras and U. S. Southern Atlantic Chart Areas	

## **List of Tables**

Table 1: Change Log	2
Table 2: eVTR Requirements by Vessel Permit Type	9
Table 3: Converting 12-Hour Time to 24-Hour Time	14
Table 4: Trawl Gear Codes	15
Table 5: Dredge Gear Codes	16
Table 6: Pot and Trap Gear Codes	16
Table 7: Gillnet Gear Codes	17
Table 8: Hook and Line Gear Codes	17
Table 9: Other Gear Codes	17
Table 10: Position to Report by Gear Type	19
Table 11: Fishing Effort Information by Gear Type = Trawl	21
Table 12: Fishing Effort Information by Gear Type = Dredge	
Table 13: Fishing Effort Information by Gear Type = Gillnet	21
Table 14: Fishing Effort Information by Gear Type = Pots	22
Table 15: Fishing Effort Information by Gear Type = Seines	22
Table 16: Fishing Effort Information by Gear Type = Rod & Reel / Handline	
Table 17: Fishing Effort Information by Gear Type = Diving	23
Table 18: Fishing Effort Information by Gear Type = Longline	23
Table 19: Fishing Effort Information by Gear Type = Harpoon	23
Table 20: Fishing Effort Information by Gear Type = Cast Net	24
Table 21: Fishing Effort Information by Gear Type = Traps	
Table 22: Fishing Effort Information by Gear Type = Hand Rake	24
Table 23: Dealer Codes	26
Table 24: Species Codes for Groundfish	27
Table 25: Species Codes for Flounders	
Table 26: Species Codes for Skates	
Table 27: Species Codes for Pelagics	29
Table 28: Species Codes for Other Finfish (Northern)	
Table 29: Species Codes for Other Finfish (Southern)	
Table 30: Species Codes for Tuna	
Table 31: Species Codes for Sharks	
Table 32: Species Codes for Other	
Table 33: Species Codes for Shellfish	
Table 34: Species Codes for Invertebrates	37
Table 35: Species Codes for Sea Turtles	38



Last Modified on: 10/15/2021 Page 8 of 48

## **Overview**

This guide provides the information that you need to satisfy the reporting requirements for fishing in the Greater Atlantic Region under a Federal permit.

**NOTE:** For general questions about Vessel Trip Reporting, please call (978) 281-9246. For eVTR assistance, call (978) 281-9188 or email nmfs.gar.reporting@noaa.gov.

## eVTR Requirements by Vessel Permit Type

<u>Table 2</u> provides information about the reporting requirements for each type of fishing permit in the Greater Atlantic Region.

Table 2: eVTR Requirements by Vessel Permit Type

Permit Type	Required Frequency of Reporting
Party or Charter permit for: Summer Flounder, Scup, Black Sea Bass, Atlantic Bluefish, Atlantic Mackerel / Squid / Butterfish, Tilefish	All eVTRs must be electronically submitted within 48 hours of landing for all trip types (commercial, party, charter, and recreational). regardless of permit type or species targeted.
Permit for: Atlantic Herring, Atlantic Mackerel / Squid / Butterfish, Northeast Multispecies, Atlantic Surfclam and Ocean Quahog	All eVTRs must be electronically submitted within 48 hours of landing for all trip types (commercial, party, charter, and recreational). regardless of permit type or species targeted.
Permit for: Atlantic Bluefish, Atlantic Deep-Sea Red Crab, Atlantic Sea Scallop, Black Sea Bass, Monkfish, Northeast Skate, Scup, Spiny Dogfish, Summer Flounder, Tilefish	All eVTRs must be electronically submitted within 48 hours of landing for all trip types (commercial, party, charter, and recreational). regardless of permit type or species targeted.
Permit for: American Lobster and no other Greater Atlantic Region vessel permit	No requirement to submit trips reports (check with your state, which may require reporting)

## **Defining Fishing Trip Activity That Requires an eVTR**

If your vessel is issued any of the fishery permits with reporting requirements shown in <u>Table 2</u>, you are required to complete an eVTR for every fishing trip, whether the vessel is fishing in state or federal waters, or in another region of the country, such as Gulf of Mexico. This is true for all trips, no matter what species is being fished for or caught; preparing to catch or harvest fish, or attempting to catch or harvest fish, must be reported even if no landings are made. Having an observer or at-sea monitor on board during a trip *does not* relieve you from this requirement.

Last Modified on: 10/15/2021 Page 9 of 48

**NOTE:** The trip is the period of time during which these activities are conducted, beginning when the vessel leaves port and ending when the vessel returns to port.

## **Reporting Under Specific Circumstances**

Read this section to understand how specific circumstances can affect eVTR reporting.

#### No Fish Caught or No Fish Onboard

You are required to report fishing trips even if no fish are caught or onboard if the following events occur:

- If you begin a fishing trip, but must return to port before setting or retrieving gear because
  of issues like bad weather or a mechanical problem, you must complete an eVTR. Provide
  Sail and Land information, trip category, number of crew (and anglers if necessary) and
  provide your reason for returning to port. For further guidance, refer to your eVTR
  instructions.
- If you make a fishing trip to set gear, you must complete an eVTR. Provide Sail and Land information, trip category, number of crew and indicate this was a Set Gear trip. For further guidance, refer to your eVTR instructions.
- If you make a fishing trip and do not catch any fish, you must complete an eVTR. Provide all trip and effort information, then enter **No Catch** or **NC** into the Species Code field. For further guidance, refer to your eVTR instructions.

#### No eVTR Required

There are several instances where an eVTR isn't required for a trip:

- If you are transiting without any product onboard and don't engage in any fishing activity.

  For example, you're moving your vessel to a shipyard or you're returning to your home port.
- If you are operating under a scientific Letter of Acknowledgement (LOA)
- If you are operating as a Carrier Vessel.

#### When to Complete and Submit More Than One eVTR Effort

You must complete a new effort each time you change fishing area, gear or mesh / ring. This means a new effort is required each time you do the following:

- Change the chart area (inshore or offshore) in which you are fishing.
- Change the type of gear you are using.
- Change the mesh size or ring size in the gear you are using.

Last Modified on: 10/15/2021 Page 10 of 48

#### How to Report When You Fish in More than One Chart Area

If your fishing activity occurs in more than one chart area, you must submit a new eVTR effort for each chart area where you started to haul back or retrieve gear. If your tow or the placement of your fixed gear (for example, gillnets) crosses chart area boundaries, the area you report must be the area you were in when you started to retrieve or haul back your gear.

For the gear types shown in the Gear Code tables in this document (<u>Table 4: Trawl Gear Codes</u>, <u>Table 5: Dredge Gear Codes</u>, <u>Table 6: Pot and Trap Gear Codes</u>, <u>Table 7: Gillnet Gear Codes</u>, <u>Table 8: Hook and Line Gear Codes</u>, and <u>Table 9: Other Gear Codes</u>), this means the following:

- For mobile gear (trawl gears and dredges), you report the area where the haulback occurs.
- For fixed gear (gillnets, longline, pots, traps, and weirs) you report the area where the hauling equipment is put into gear or retrieval of one end of the set begins.
- For purse seine gear, and other seine gears, you report the area where the skiff hits the
  water upon setting the gear, or when the first piece of gear hits the water, whichever
  occurs first.
- For handline, rod and reel, and the gears listed as Other Gear Codes (<u>Table 9</u>), you report the area where the gear is completely retrieved and aboard the vessel.

For example, if you start a tow in chart area **522**, start hauling back in area **525**, and land 100 pounds of monkfish, then all the catch from this tow would be reported in chart area **525**.

#### **Protected Species**

You must report all species caught (both kept and discarded), including protected species. To report sea turtles or ESA-listed fish species (for example, Atlantic salmon, sturgeon, giant manta rays, oceanic whitetip sharks) incidentally caught, injured, or killed, enter the species code for each turtle or fish in the **Species Code** field of the eVTR. Tables of ESA-listed species in the Northeast and Mid-Atlantic can be found at the <u>Endangered and Threatened Species in the New England/Mid-Atlantic Region</u> web site. Enter the actual number (count) of sea turtles or listed fish caught in the **Discards** field.

When an incidental mortality or injury of a marine mammal (seals, dolphins, porpoises, and whales) occurs during commercial fishing activities, you must fill out and return the Marine Mammal Authorization Program Mortality & Injury Reporting Form within 48 hours of returning from the trip on which the incident occurred. You may obtain additional information, including a reporting form, by visiting the Marine Mammal Authorization Program web site or by calling (978) 281-9328.

The National Marine Fisheries Service requires vessel trip information for the conservation and management of marine fishery resources in accordance with the Magnuson-Stevens Fishery Conservation and Management Act.

The data reported will be used to develop, implement, and monitor fishery management strategies and for a variety of other uses. Submission is mandatory for those persons falling under the requirements of 50 CFR 648.7 (b). All data submitted will be handled as Confidential material in accordance with NOAA Administrative Orders. Public reporting burden for the

Last Modified on: 10/15/2021 Page 11 of 48

survey is estimated to average 5 minutes per response, including the time for reviewing instructions, searching existing data sources, gathering and maintaining the data needed, and completing and reviewing the collection of information. Send comments regarding this burden estimate or any other aspect of this collection of information, including suggestions for reducing this burden, to NOAA Fisheries, 55 Great Republic Drive, Gloucester, MA 01930.

Notwithstanding any other provision of the law, no person is required to respond to, nor shall any person be subject to a penalty for failure to comply with, a collection of information subject to the requirements of the Paperwork Reduction Act, unless that collection of information displays a currently valid OMB Control Number. This information can be found on the web page <u>Electronic Vessel Trip Reporting Software Options</u>.

#### **Privacy Act Statement**

Authority: The collection of this information is authorized under the Magnuson-Stevens Fishery Conservation and Management Act, 16 U.S.C 1801 et seq.

Purpose: The Magnuson-Stevens Act requires that conservation and management measures must prevent over fishing while achieving, on a continuing basis, the optimum yield from each fishery. Vessel logbooks are essential tools in the management of fishery resources. Section 303(a)(5) of the Magnuson-Stevens Act specifically identifies the kinds of data to be collected for fishery management plans (FMPs).

Routine Uses: The Department will use this information for effective fishery management. Disclosure of this information is permitted under the Privacy Act of 1974 (5 U.S.C. Section 552a), to be shared within NMFS offices, in order to coordinate monitoring and management of sustainability of fisheries and protected resources, as well as with the applicable State or Regional Marine Fisheries Commissions and International Organizations.

Disclosure of this information is also subject to all of the published routine uses as identified in the COMMERCE/NOAA-6, Fishermen's Statistical Data.

Disclosure: Submission is mandatory for those persons falling under the requirements of 50 CFR 648.7 (b). If the information is not provided, permit status may be affected.

Last Modified on: 10/15/2021 Page 12 of 48

## Filling Out the eVTR

Each eVTR application functions differently but generally collects the same trip information.

For detailed instructions on submitting eVTRs through GARFO's Fish Online eVTR applications, refer to the following web pages on the GARFO web site that are appropriate for your operations:

- How to Complete a For-hire eVTR Using Fish Online eVTR App for iOS
- How to Complete a Commercial eVTR Using Fish Online eVTR App for iOS
- How to Complete a Private Recreational eVTR Using Fish Online eVTR App for iOS
- How to Complete a Commercial eVTR Using Fish Online eVTR Web App
- How to Complete a For-hire eVTR Using Fish Online eVTR Web App
- How to Complete a Private Recreational eVTR Using Fish Online eVTR Web App

For an overview of the eVTR app and software options available to you for Vessel Trip Reporting, refer to the following web page:

• Electronic Vessel Trip Reporting Software Options

## eVTR Fields

Different eVTR apps collect the same core information, but those apps do not function identically. Each app collects additional information, and field names can differ. This section provides the core fields that are collected by eVTR applications and also provides a definition for each of these fields.

**NOTE:** You must correctly complete all fields on the eVTR or else the system will not accept the eVTR; you will have to correct any mistakes before you can successfully submit the eVTR.

# Vessel Name, USCG Documentation or State Registration, NMFS Vessel Permit Number

If required by your eVTR application, select or enter your vessel name or NMFS Vessel Permit Number.

#### **Date and Time Sailed**

Enter the month, day, year and time you sailed as requested by your eVTR application. If your eVTR application requests 24-hour (military) time, refer to <a href="Table 3">Table 3</a>.

#### **Date and Time Landed**

Enter the month, day, year and time you arrived in port. If your eVTR application requests 24-hour (military) time, refer to Table 3.

Last Modified on: 10/15/2021 Page 13 of 48

Table 3: Converting 12-Hour Time to 24-Hour Time

Midnight to Noon Conversion	Noon to Midnight Conversions
12:00 AM = 00:00 (Midnight)	12:00 PM = 12:00 (Noon)
1:00 AM = 01:00	1:00 PM = 13:00
2:00 AM = 02:00	2:00 PM = 14:00
3:00 AM = 03:00	3:00 PM = 15:00
4:00 AM = 04:00	4:00 PM = 16:00
5:00 AM = 05:00	5:00 PM = 17:00
6:00 AM = 06:00	6:00 PM = 18:00
7:00 AM = 07:00	7:00 PM = 19:00
8:00 AM = 08:00	8:00 PM = 20:00
9:00 AM = 09:00	9:00 PM = 21:00
10:00 AM = 10:00	10:00 PM = 22:00
11:00 AM = 11:00	11:00 PM = 23:00

## **Trip Type**

Enter trip type as Commercial, Recreational, Party or Charter (or Headboat, depending on the eVTR application used).

#### # of Crew

Enter the total number of crew members including the captain. If you have an Observer onboard do not include them in the crew count. Party or Charter vessels should include all crew members or employees on board for the trip.

## # of Anglers

For party, charter, or recreational trips only: enter the total number of anglers, excluding the vessel's crew.

#### **Gear Code**

For the fishing gear you used, select the appropriate gear code in your eVTR application. If the appropriate gear code is not provided in your eVTR application, please contact your eVTR vendor. For reference, the following gear codes in <a href="Table 4">Table 5</a>, <a href="Table 6">Table 6</a>, <a href="Table 6">Table 7</a>, <a href="Table 8">Table 8</a>, and <a href="Table 9">Table 9</a> are used by GARFO's Fish Online eVTR applications.

Last Modified on: 10/15/2021 Page 14 of 48

**NOTE:** You must complete a new Effort each time you change fishing gears during a trip. For further guidance, refer to your eVTR instructions.

**Table 4: Trawl Gear Codes** 

Gear Code	Gear Description
ОВР	OTTER TRAWL, LARGE MESH BELLY PANEL
OHS	OTTER TRAWL, HADDOCK SEPARATOR
ОТВ	OTTER TRAWL, BEAM
ОТС	OTTER TRAWL, BOTTOM, SCALLOP
OTF	OTTER TRAWL, BOTTOM, FISH
ОТМ	OTTER TRAWL, MIDWATER
ОТО	OTTER TRAWL, BOTTOM, OTHER
OTR	OTTER TRAWL, RUHLE
OTS	OTTER TRAWL, BOTTOM, SHRIMP
ОТТ	OTTER TRAWL, BOTTOM, FISH, JOINED (TWIN TRAWL)
TTS	OTTER TRAWL, BOTTOM, SHRIMP, JOINED (TWIN TRAWL)
PTM	PAIR TRAWL, MIDWATER
PTB	PAIR TRAWL, BOTTOM
PUR	SEINE, PURSE
SED	SEINE, DANISH
SEH	SEINE, HAUL
SES	SEINE, SCOTTISH
STS	SEINE, STOP

Last Modified on: 10/15/2021 Page 15 of 48

**Table 5: Dredge Gear Codes** 

Gear Code	Gear Description
DRC	DREDGE, OCEAN QUAHOG/SURF CLAM
DRM	DREDGE, MUSSEL
DRO	DREDGE, OTHER
DRS	DREDGE, SCALLOP, STANDARD
DSC	DREDGE, SCALLOP, STANDARD W/CHAIN MAT
DTS	DREDGE, SCALLOP, TURTLE DEFLECTOR
DTC	DREDGE, SCALLOP, TURTLE DEFLECTOR W/CHAIN MAT
DRU	DREDGE, URCHIN

**Table 6: Pot and Trap Gear Codes** 

Gear Code	Gear Description
PTC	POT, CRAB
PTE	POT, EEL
PTF	POT,FISH
PTH	POT, HAG
PTL	POT, LOBSTER
РТО	POT, OTHER
PTS	POT, SHRIMP
PTW	POT, CONCH/WHELK
PTX	POTS, MIXED
TRP	TRAP
WEI	WEIR

Last Modified on: 10/15/2021 Page 16 of 48

**Table 7: Gillnet Gear Codes** 

Gear Code	Gear Description
GND	GILL NET, DRIFT, LARGE MESH
GNO	GILL NET, OTHER
GNR	GILL NET, RUNAROUND
GNS	GILL NET, SINK
GNT	GILL NET, DRIFT, SMALL MESH

**Table 8: Hook and Line Gear Codes** 

Gear Code	Gear Description
LLB	LONGLINE, BOTTOM
LLP	LONGLINE, PELAGIC
HND	HAND LINE/ROD & REEL

**Table 9: Other Gear Codes** 

Gear Code	Gear Description
CST	CAST
DIV	DIVING GEAR
FYK	FYKE NET
HRP	HARPOON
MIX	MIXED GEAR
RAK	HAND RAKE
ОТН	OTHER GEAR

## Mesh/ Ring Size

Enter mesh/ring size of the gear being fished. Use the definitions in the Fishing Effort Information by Gear Type tables (<u>Table 11</u> through <u>Table 22</u> in this document). If more than one mesh/ring size was used in a haul (for example, multiple mesh sizes in a string of gillnets), enter the average mesh size per haul.

**NOTE:** You must complete a new Effort each time you change mesh/ring sizes during a trip. For further guidance, refer to your eVTR instructions.

Last Modified on: 10/15/2021 Page 17 of 48

## **Gear Quantity**

Enter the quantity of gear being fished per haul. Use the definitions in the Fishing Effort Information by Gear Type tables (<u>Table 11</u> through <u>Table 22</u> in this document). If more than one of this gear type was used during the trip, enter the average quantity of gear per haul.

#### **Gear Size**

Enter the size of gear being fished using the definitions in the Fishing Effort Information by Gear Type tables (<u>Table 11</u> through <u>Table 22</u> in this document).

#### **Fishing Depth**

Enter the average depth as requested by your eVTR application.

#### **Number of Hauls**

Enter the total number of tows, sets, or strings you hauled as appropriate for your gear using the Fishing Effort Information by the Gear Type tables (<u>Table 11</u> through <u>Table 22</u> in this document).

#### **Chart Area**

If required by your eVTR application, enter the three-digit chart area fished. If you're not sure of the appropriate chart area, charts are supplied in <u>Figure 1</u>, <u>Figure 2</u>, <u>Figure 3</u>, <u>Figure 4</u>, <u>Figure 5</u>, <u>Figure 6</u>, <u>Figure 7</u>, and <u>Figure 8</u> at the back of this document.

Area fished may be an offshore area (indicated by bold font in the charts) or an inshore area (indicated by small font in the charts). For each area (inshore or offshore) where the start of haul back occurred during a trip, a separate eVTR effort for each area must be completed using the three-digit code from the appropriate chart.

For instance, if nine of your tows ended in one area you would report this area on your eVTR. If on the tenth tow you crossed into a new area and started hauling back in that area, you would complete a separate Effort for that tow; any change in gear type, mesh/ring size or chart area requires documenting a separate Effort for that trip.

- If you're fishing north of 35 degrees latitude and east of the demarcated area boundaries, enter **899**.
- If you're south of 35 degrees latitude and east of the demarcated area boundaries, enter **799**.
- If you are fishing in the Gulf of Mexico, enter **798**.
- If fishing in the areas found on the inshore charts for MA, RI, CT, and NY state waters (Figure 3, Figure 4, Figure 5), use the inshore code (small font) when appropriate. For example, if you're fishing just off of the tip of Cape Ann (Figure 3) you would report area 116. Likewise, if you are fishing just off of New Haven in Long Island Sound (Figure 5) you would report area 143.

Last Modified on: 10/15/2021 Page 18 of 48

- Catch should be reported based upon the chart area (and corresponding eVTR) where the start of your haul back occurred.
  - For mobile gear (trawls and dredges), this is when the hauling equipment is put into gear with the intention of hauling back and retrieval of net/dredge begins.
  - For fixed gear (gillnets, longline, pots, traps, and weirs), this is when the hauling equipment is put into gear or retrieval of one end of the set begins.
  - For purse seine gear, and other seines, this is when the skiff hits the water upon setting the gear, or the first piece of gear hits the water, whichever occurs first.
  - For all other gears (handline, rod and reel, and the gears listed in <u>Table 9</u> as **Other**), you report the area where the gear is *completely* retrieved and aboard the vessel.

#### Latitude

If required by your eVTR application, enter the latitude where the majority of your haulbacks or fishing efforts occurred.

## Longitude

If required by your eVTR application, enter the longitude where the majority of your haulbacks or fishing efforts occurred. The Position to Report by Gear Type Table (<u>Table 10</u>) defines, by gear type, the position to report for the "majority of fishing effort".

Table 10: Position to Report by Gear Type

Gear Type	Reporting Position
Trawl	Location of the start of haul back for the longest tow
Dredge	Location of the start of haul back for the longest tow
Gillnet	Location of the start of haul back for the string with the most panels
Pots	Location of the start of haul back for the string with the most pots
Seines	Location of the start of haul back for the longest soak
Rod & Reel / Hand Line	Location of the majority of casts (or if drifting, where the first cast of the drift occurred)
Diving	Location where the last dive ended
Longline	Location of the start of haul back for the longest line
Harpoon	Location of the majority of casts (or if drifting, where the first cast of the drift occurred)
Cast Net	Location of the majority of casts (or if drifting, where the first cast of the drift occurred)
Traps	Location of the start of haul back for the string with the most traps
Hand Rake	Location where the majority of raking occurred

Last Modified on: 10/15/2021 Page 19 of 48

#### Tow/Soak Time

- Enter the Tow/Soak Time based on the gear used.
  - For Mobile Gear (trawl, dredges, etc.), enter the average amount of time per tow which
    is defined as the time the gear is completely hooked up to when the gear is completely
    hauled back.
  - For Fixed Gear (gill nets, long lines, pots, etc.), enter the average time that the gear soaked which is defined as starting when the first piece of gear is deployed and ending when the last piece of gear is hauled back.
  - o For Seines, enter the **average** soak time per haul
  - For Rod & Reel / Hand Line, enter the total amount of time the lines were actually fishing.
  - o For Harpoon, enter the **total** amount of time spent searching for targeted species.
  - o For Diving, enter the dive time.

The Fishing Effort Information by Gear Type tables (<u>Table 11</u> through <u>Table 22</u>) immediately following summarize how mesh/ring size, gear quantity, gear size, number of hauls and tow/soak time should be entered for different gear types.

**NOTE:** Some apps may collect gear quantity even if GARFO does not require it.

Last Modified on: 10/15/2021 Page 20 of 48

Table 11: Fishing Effort Information by Gear Type = Trawl

Reporting Field	Description
Mesh/Ring Size	Smallest mesh size used in Cod end or liner
Gear Quantity	Number of individual trawls being towed at one time
Gear Size	Sweep (foot rope) length in feet
Number of Hauls	Number of tows hauled per trip
Tow/Soak Time	Average tow time per haul (hours : minutes)

Table 12: Fishing Effort Information by Gear Type = Dredge

Reporting Field	Description
Mesh/Ring Size	Ring size
Gear Quantity	Number of individual dredges being towed at one time
Gear Size	Dredge width in inches
Number of Hauls	Number of tows hauled per trip
Tow/Soak Time	Average tow time per haul (hours : minutes)

Table 13: Fishing Effort Information by Gear Type = Gillnet

Reporting Field	Description
Mesh/Ring Size	Mesh size
Gear Quantity	Average number of nets per string
Gear Size	Average length of the nets used in a string (not the entire string)
Number of Hauls	Total number of strings hauled per trip (For example, a string 3000 feet in total length would typically consist of 10 nets (Gear Quantity) with an average length of 300 feet [Gear Size]).
Tow/Soak Time	Average soak time per haul (hours : minutes)

Last Modified on: 10/15/2021 Page 21 of 48

Table 14: Fishing Effort Information by Gear Type = Pots

Reporting Field	Description
Mesh/Ring Size	Entrance (ring, hoop) size
Gear Quantity	Average number of pots per string
Gear Size	Total number of pots in the water
Number of Hauls	Total number of strings hauled per trip
Tow/Soak Time	Average soak time per haul (hours : minutes)

Table 15: Fishing Effort Information by Gear Type = Seines

Reporting Field	Description
Mesh/Ring Size	Mesh size
Gear Quantity	Number of nets
Gear Size	Length of head rope in feet
Number of Hauls	Number of seines hauled per trip
Tow/Soak Time	Average soak time per haul (hours : minutes)

Table 16: Fishing Effort Information by Gear Type = Rod & Reel / Handline

Reporting Field	Description
Mesh/Ring Size	<leave blank=""></leave>
Gear Quantity	Average number of hooks per line
Gear Size	<leave blank=""></leave>
Number of Hauls	<leave blank=""></leave>
Tow/Soak Time	Enter total amount of time the lines were fishing

Last Modified on: 10/15/2021 Page 22 of 48

Table 17: Fishing Effort Information by Gear Type = Diving

Reporting Field	Description
Mesh/Ring Size	<leave blank=""></leave>
Gear Quantity	<leave blank=""></leave>
Gear Size	<leave blank=""></leave>
Number of Hauls	<leave blank=""></leave>
Tow/Soak Time	Dive time (hours : minutes)

Table 18: Fishing Effort Information by Gear Type = Longline

Reporting Field	Description
Mesh/Ring Size	<leave blank=""></leave>
Gear Quantity	Number of hooks per line
Gear Size	Main line length to the nearest tenth of a nautical mile (for example, 1.5)
Number of Hauls	Number of sets hauled
Tow/Soak Time	Average soak time per haul (hours : minutes)

Table 19: Fishing Effort Information by Gear Type = Harpoon

Reporting Field	Description
Mesh/Ring Size	<leave blank=""></leave>
Gear Quantity	Number of harpoons
Gear Size	<leave blank=""></leave>
Number of Hauls	Number of throws
Tow/Soak Time	Total amount of time spent searching for targeted species (hours : minutes)

Last Modified on: 10/15/2021 Page 23 of 48

Table 20: Fishing Effort Information by Gear Type = Cast Net

Reporting Field	Description
Mesh/Ring Size	Mesh size
Gear Quantity	<leave blank=""></leave>
Gear Size	Average radius of net(s)
Number of Hauls	Number of hauls
Tow/Soak Time	Total amount of time spent searching for targeted species (hours : minutes)

Table 21: Fishing Effort Information by Gear Type = Traps

Reporting Field	Description
Mesh/Ring Size	Mesh size of crib
Gear Quantity	Number of traps
Gear Size	Length of leader (feet)
Number of Hauls	number of sets lifted
Tow/Soak Time	Average soak time per haul (hours : minutes)

Table 22: Fishing Effort Information by Gear Type = Hand Rake

Reporting Field	Description
Mesh/Ring Size	<leave blank=""></leave>
Gear Quantity	<leave blank=""></leave>
Gear Size	<leave blank=""></leave>
Number of Hauls	<leave blank=""></leave>
Tow/Soak Time	Total time spent fishing (hours : minutes)

Last Modified on: 10/15/2021 Page 24 of 48

## **Species Code**

Enter the species or species code for each species caught. You can find the species codes in the section <u>Species Codes By Category</u>. If species were caught that are not provided in your eVTR app, please contact the app vendor for assistance.

**NOTE**: Species codes, units of measure, etc., may vary from those provided in the tables in the section <u>Species Codes By Category</u>, depending on the eVTR application being used.

#### **Kept**

- Commercial Trips
  - Enter the hail weight (in pounds) of each species in the **Kept** field. Groundfish catch retained for home consumption should have its fillet weight entered.
- Recreational Trips
   Enter the count for each species in the **Kept** field.
- Party & Charter Trips
   Enter the count for each species in the **Kept** field.

#### **Discarded**

- Commercial Trips
   Enter the hail weight (in pounds) of each species in the **Discarded** field.
- Recreational Trips
   Enter the count of each species in the **Discarded** field.
- Party & Charter Trips
   Enter the count of each species in the **Discarded** field.

**NOTE:** In the case of lobsters, only those that are dead should be annotated under Discards.

Last Modified on: 10/15/2021 Page 25 of 48

## **Dealer Information**

Select or enter the federally permitted dealer purchasing your catch. If catch is not sold to a federally permitted dealer, enter the appropriate dealer code listed in <u>Table 23</u>: <u>Dealer Codes</u>.

**Table 23: Dealer Codes** 

Dealer Code	Definition
1	Seized for Violations
2	Sold to another vessel for bait or retained as bait
4	Retained for future sale
5	Sold to a non-Federal dealer (non-Federally regulated species only)
6	Sub legal catch landed for research
7	Legal catch landed for research (EFP trips only)
8	Landed, unmarketable catch (LUMF)
99998	Used for home consumption

#### **Date Sold**

Select or enter the month, day and year that each species of your catch was sold.

## **Offloading Port or Landing Port**

For commercial trips, enter the port where each species was physically offloaded. For Party, Charter or Recreational trips, enter the port where the trip ended or landed.

Last Modified on: 10/15/2021 Page 26 of 48

# **Species Codes By Category**

Use this section to locate the alphabetic species codes by category (for example, groundfish or pelagics). Enter the species code into the Species Code field of your eVTR application.

**NOTE:** Species codes, units of measure, etc., may vary from those provided in the Species Codes tables, depending on the eVTR application being used. If you catch species that are not provided in your eVTR app, please contact the app vendor for assistance.

**Table 24: Species Codes for Groundfish** 

Species Code	Species Name
COD	COD
CUSK	CUSK
HADD	HADDOCK
RHAK	HAKE, RED/LING
SHAK	HAKE, SILVER/WHITING
SPHAK	HAKE, SPOTTED
WHAK	HAKE, WHITE
MONK	MONKFISH/ANGLERFISH/GOOSEFISH
MONKH	MONK HEADS
MONKL	MONK LIVERS
MONKT	MONK TAILS
POUT	OCEAN POUT
POLL	POLLOCK
RED	REDFISH/OCEAN PERCH
CAT	WOLFISH/OCEAN CATFISH

Last Modified on: 10/15/2021 Page 27 of 48

**Table 25: Species Codes for Flounders** 

Species Code	Species Name
FLDAB	AMERICAN PLAICE/DAB
FLFSP	FOURSPOT
FLSD	SAND-DAB/WINDOWPANE/BRILL
FLSOU	SOUTHERN
FLUKE	SUMMER/FLUKE
FLBB	WINTER/BLACKBACK
FLGS	WITCH/GRAY SOLE
FLYT	YELLOWTAIL
HAL	HALIBUT, ATLANTIC
HALG	HALIBUT, GREENLAND

**Table 26: Species Codes for Skates** 

Species Code	Species Name
SKHEAD	SKATE,HEAD
SKRACK	SKATE,RACK
SKBARN	SKATE,BARNDOOR
SKCL	SKATE, CLEARNOSE
SKL	SKATE,LITTLE (SUMMER)
SKLWIN	SKATE, LITTLE/WINNER
SKROSE	SKATE, ROSETTE
SKSM	SKATE, SMOOTH
SKTHOR	SKATE, THORNY
SKWIN	SKATE, WINTER
SKBARNW	SKATE WINGS, BARNDOOR
SKCLW	SKATE WINGS, CLEARNOSE
SKLW	SKATE WINGS, LITTLE(SUMMER)

Last Modified on: 10/15/2021 Page 28 of 48

Species Code	Species Name
SKLWINW	SKATE WINGS, LITTLE/WINTER
SKROSEW	SKATE WINGS, ROSETTE
SKSMW	SKATE WINGS, SMOOTH
SKTHORW	SKATE WINGS, THORNY
SKHEAD	SKATE,HEAD

**Table 27: Species Codes for Pelagics** 

Species Code	Species Name
ALWF	ALEWIFE
ANCH	ANCHOVY
HERR	HERRING, ATLANTIC
HRAT	HERRING, ATLANTIC THREAD
HRBB	HERRING, BLUE BACK
HRRD	HERRING, ROUND
MEN	MENHADEN
HSNS	HERRING AND SARDINE
ESC	ESCOLAR
SMLT	SMELT
BLU	BLUEFISH
BON	BONITO
BUT	BUTTERFISH
HALF	HALFBEAK
HARV	HARVEST FISH
MACK	MACKEREL, ATLANTIC
MACC	MACKEREL, ATLANTIC CHUB
MACB	MACKEREL, BULLET
FRI	MACKEREL, FRIGATE/BOO HOO

Last Modified on: 10/15/2021 Page 29 of 48

Species Code	Species Name
KGM	MACKEREL, KING
SSM	MACKEREL, SPANISH
SARSC	SARDINE, SCALED
SARSP	SARDINE, SPANISH
SAURY	SAURY, ATLANTIC
SHAD	SHAD, AMERICAN
SHDG	SHAD, GIZZARD
SHDH	SHAD, HICKORY
DOL	DOLPHIN FISH/MAHI MAHI
вим	MARLIN, BLUE
WHM	MARLIN, WHITE
SUN	OCEAN SUNFISH/ MOOLA
SWO	SWORDFISH
ОРАН	OPAH/MOONFISH

## Table 28: Species Codes for Other Finfish (Northern)

Species Code	Species Name
SAL	ATLANTIC SALMON
BBR	BLACK BELLIED ROSEFISH
ARGT	ARGENTINE
BSB	SEA BASS, BLACK
CUN	CUNNER
GREN	GREENEYE
JDO	JOHN DORY
LANT	LANTERNFISH
LUMP	LUMPFISH
HATCH	HATCHETFISH/PEARLSIDES

Last Modified on: 10/15/2021 Page 30 of 48

Species Code	Species Name
PERW	PERCH, WHITE
PUF	PUFFER, NORTHERN
JPG	PORGY, JOLTHEAD
RPG	PORGY, RED
WPG	PORGY, WHITEBONE
RSC	ROUGH SCAD
SAND	SAND LANCE
SCUL	SCULPINS
SCUP	SCUP/PORGY
SRAV	SEA RAVEN
SROB	SEA ROBINS
SIL	SILVERSIDES, ATLANTIC
SILNS	SILVERSIDE, NOT SPECIFIED
SPOT	SPOT
STB	STRIPED BASS/ROCKFISH
STUR	STURGEON, ATLANTIC
STSN	STURGEON, SHORT-NOSE
TAU	TAUTOG
TILEB	TILEFISH, BLUELINE
TILEG	TILEFISH, GOLDEN
TILES	TILEFISH, SAND
TOAD	TOADFISH, OYSTER
WHB	WHITING, BLACK

Last Modified on: 10/15/2021 Page 31 of 48

Table 29: Species Codes for Other Finfish (Southern)

Species Code	Species Name
BARRA	BARRACUDA
BAR	BARRELFISH
RUNB	BLUE RUNNER
COBIA	COBIA
CREV	CREVALLE
CRO	CROAKER, ATLANTIC
DRUMB	DRUM, BLACK
DRUMR	DRUM, RED
GAR	GARFISH
GRPCO	GROUPER, CONEY
GAG	GROUPER, GAG
GRAYSBY	GROUPER, GRAYSBY
GRPRED	GROUPER, RED
SCAMP	GROUPER, SCAMP
GRPSN	GROUPER, SNOWY
GRPW	GROUPER, WARSA
GRPR	GROUPER, OTHER
GRUNT	GRUNT
GRUNTW	GRUNT, WHITE
ТОМТ	GRUNT, TOMTATE
HINDRED	HIND, RED
HINDRO	HIND, ROCK
HINDSP	HIND, SPECKLE
HGF	HOGFISH
LADY	LADYFISH
MUL	MULLETS

Last Modified on: 10/15/2021 Page 32 of 48

Species Code	Species Name
NSG	STARGAZER, NORTHERN
PERSA	PERCH, SAND
PIG	PIGFISH
POM	POMPANO, COMMON
RIB	RIBBONFISH
BANK	SEA BASS, BANK
SHEEP	SHEEPSHEAD
SNAPR	SNAPPER, RED
SNAPV	SNAPPER, VERMILLION
SNAPG	SNAPPER, GRAY
SNAP	SNAPPER, OTHER
SPADE	SPADEFISH
SQRF	SQUIRRELFISH
TRIG	TRIGGERFISH
TRIGGR	TRIGGERFISH, GRAY
WAH	WAHOO
WKSQ	WEAKFISH/ SEA TROUT SQUETEAGUE
WKSP	WEAKFISH/ SEA TROUT SPOTTED
WHK	WHITING, KING/KINGFISH
WRK	WRECKFISH

Last Modified on: 10/15/2021 Page 33 of 48

**Table 30: Species Codes for Tuna** 

Species Code	Species Name
ALB	ALBACORE
AMB	AMBERJACK
AMBGR	AMBERJACK, GREATER
AMBLR	AMBERJACK, LESSER
BET	BIG EYE
BLKFT	BLACKFIN
BFT	BLUEFIN
JACKA	JACK, ALMACO
LTA	LITTLE
RUDB	RUDDERFISH, BANDED
SKJ	SKIPJACK
YFT	YELLOWFIN

**Table 31: Species Codes for Sharks** 

Species Code	Species Name
DGCH	DOGFISH, CHAIN
DGSM	DOGFISH, SMOOTH
DGSP	DOGFISH, SPINY
SHBA	SHARK, BASKING
SHBN	SHARK,BIGNOSE
SHBT	SHARK, BLACKTIP
SHBL	SHARK,BLUE
SHBU	SHARK,BULL
SHDU	SHARK,DUSKY
SHFI	SHARK, FINETOOTH
SHHA	SHARK,HAMMERHEAD

Last Modified on: 10/15/2021 Page 34 of 48

Species Code	Species Name
SHLE	SHARK,LEMON
SHML	SHARK,MAKO, LONGFIN
SHMS	SHARK,MAKOM SHORTFIN
SHNI	SHARK,NIGHT
SHNU	SHARK,NURSE
SHPB	SHARK,PORBEAGLE
SHST	SHARK,SAND TIGER
SHSB	SHARK,SANDBAR
SHSN	SHARK,SHARPNOSE
SHSI	SHARK,SILKY
SHSP	SHARK,SPINNER
SHTH	SHARK,THRESHER
SHTB	SHARK,THRESHER, BIGEYE
SHTI	SHARK,TIGER
SHWH	SHARK,WHITE
SHWT	SHARK, WHITETIP

**Table 32: Species Codes for Other** 

Species Code	Species Name
EELA	EEL, AMERICAN
EELC	EEL, CONGER
CSKEEL	EEL, CUSK
HAG	HAGFISH
RAYCO	RAY,COWNOSE
RAYMA	RAY, MANTA ATLANTIC

Last Modified on: 10/15/2021 Page 35 of 48

**Table 33: Species Codes for Shellfish** 

Species Code	Species Name
CLBA	CLAM, BLOOD ARC
CLA	CLAM, ARCTIC SURF
CLR	CLAM, RAZOR
CLSO	CLAM, SOFT
CLSU	CLAM, SURF
CLH	HARD QUAHOG
CLQU	OCEAN QUAHOG
CRB	CRAB, BLUE
CRC	CRAB, CANCER
CRG	CRAB, GREEN
CRH	CRAB, HERMIT
CRHS	CRAB, HORSESHOE
CRJ	CRAB, JONAH
CRJC	CRAB, JONAH CLAWS
CRL	CRAB, LADY
CRQS	CRAB, QUEEN SNOW
CRRD	CRAB, RED
CRRK	CRAB, ROCK
CRSP	CRAB, SPIDER
LOB	LOBSTER, AMERICAN
SHRM	SHRIMP (MANTIS)
SHRP	SHRIMP (PANAEID)
SHR	SHRIMP (PANDALID)
SCAL	SCALLOP, SEA
SCALS	SCALLOP, SEA, IN SHELL

Last Modified on: 10/15/2021 Page 36 of 48

## Electronic Vessel Trip Report (eVTR) Reporting Instructions

Species Code	Species Name
SCB	SCALLOP, BAY
SCC	SCALLOP,CALICO
SCI	SCALLOP,ICELANDIC
WHKC	WHELK, CHANNELED
WHKN	WHELK, KNOBBED
WHKL	WHELK, LIGHTNING
WHWV	WHELK, WAVED
MUS	MUSSELS
OYS	OYSTERS

**Table 34: Species Codes for Invertebrates** 

Species Code	Species Name
CRUST	CRUSTACEAN, NOT SPECIFIED
JLY	JELLY FISH
MOLL	MOLLUSK, NOT SPECIFIED
ОСТ	OCTOPUS
CUC	SEA CUCUMBERS
URCH	SEA URCHINS
ILX	SQUID/ILLEX
LOL	SQUID/LOLIGO
STAR	STARFISH

Last Modified on: 10/15/2021 Page 37 of 48

**Table 35: Species Codes for Sea Turtles** 

Species Code	Species Name
GRTU	GREEN
нати	HAWKSBILL
RITU	KEEMPS RIDLEY
LETU	LEATHERBACK
LOTU	LOGGERHEAD
UNTU	UNIDENTIFIED

## Frequently Asked Questions (FAQs)

This section provides answers for the most frequently-asked questions that occur when reporting trips.

**NOTE:** Additional questions may be found at the web page <u>Frequent Questions: Electronic</u> <u>Vessel Trip Reporting</u>.

1. **Question:** If I change gear type, mesh size, or chart area fished during a trip, how do I complete my eVTR?

**Answer**: Complete a separate Effort for any change in gear type, mesh/ring size or chart area. For further guidance, refer to your eVTR instructions.

2. Question: Do I have to complete a report if I am going out just to set gear?

**Answer**: Yes. If you make a fishing trip to set gear, you must complete an eVTR. Provide Sail and Land information, trip category, number of crew and indicate this was a 'Set Gear' trip. For further guidance, refer to your eVTR instructions.

3. **Question**: Do I have to complete a report if I return to port prior to engaging in any fishing activity (e.g., mechanical breakdown, bad weather)?

**Answer**: Yes. If you begin a fishing trip, but must return to port prior to engaging in any fishing activity, you must complete an eVTR. Provide Sail and Land information, trip category, number of crew (and anglers if necessary) and provide your reason for returning to port. For further guidance, refer to your eVTR instructions.

4. **Question**: Do I have to complete a report if I'm using my federally permitted vessel to fish recreationally?

**Answer**: Yes. Federally permitted vessels must report every trip that they take. Recreational trips which use a federally permitted vessel require an eVTR to be submitted. Provide all trip and effort information including species caught and discarded. When reporting species kept, please use the **99998** Home Consumption dealer code.

Last Modified on: 10/15/2021 Page 38 of 48

5. **Question**: What if I don't land any fish on a trip?

**Answer**: If you make a fishing trip and do not catch any fish, you must complete an eVTR. Provide all trip and effort information, then enter **No Catch** or **NC** into the Species Code field. For further guidance, refer to your eVTR instructions.

- 6. **Question**: Do I have to give my eVTR Trip ID to the dealer(s) that I sold my catch to? **Answer**: Yes. You are required to provide the eVTR Trip ID to each Federal dealer to whom you sell your catch. Trip IDs can be found in your eVTR application. They are automatically generated when you begin reporting your trip. If you cannot locate your eVTR Trip ID, contact your app vendor.
- 7. **Question**: I gave the wrong eVTR Trip ID to my dealer. Can I alter the eVTR Trip ID to match the number I gave my dealer?

**Answer**: No. The eVTR Trip ID is unique and cannot be altered. Contact your dealer(s) to have them correct their Dealer reports.

- 8. **Question**: How long am I required to keep records relating to my eVTRs? **Answer**: You are not required to keep records upon which eVTRs are based. However, you may want retain these records for their ability to help verify your catch data.
- 9. Question: If I'm fishing outside of the Greater Atlantic Region (e.g. in the Gulf of Mexico or off the coast of Florida or on the High Seas for Tuna) do I have to submit eVTRs?
  Answer: Yes. If your vessel is issued a permit from the Greater Atlantic region you are required to submit an eVTR regardless of where the fishing activity took place or the species

targeted. The one exception to this is for vessels that are only permitted for American

## **Chart Areas**

Lobster.

This section provides maps of the possible chart areas that you can reference when you are entering your eVTR.

Last Modified on: 10/15/2021 Page 39 of 48

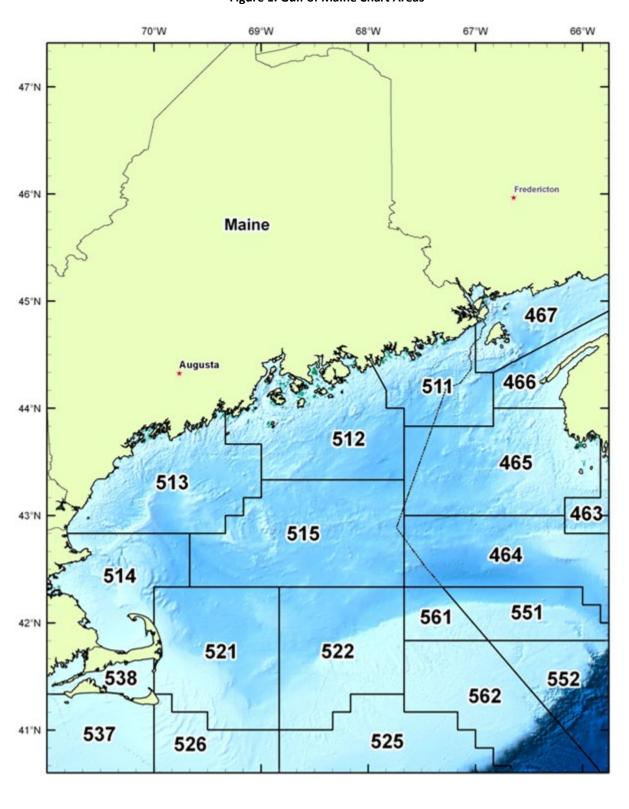


Figure 1: Gulf of Maine Chart Areas

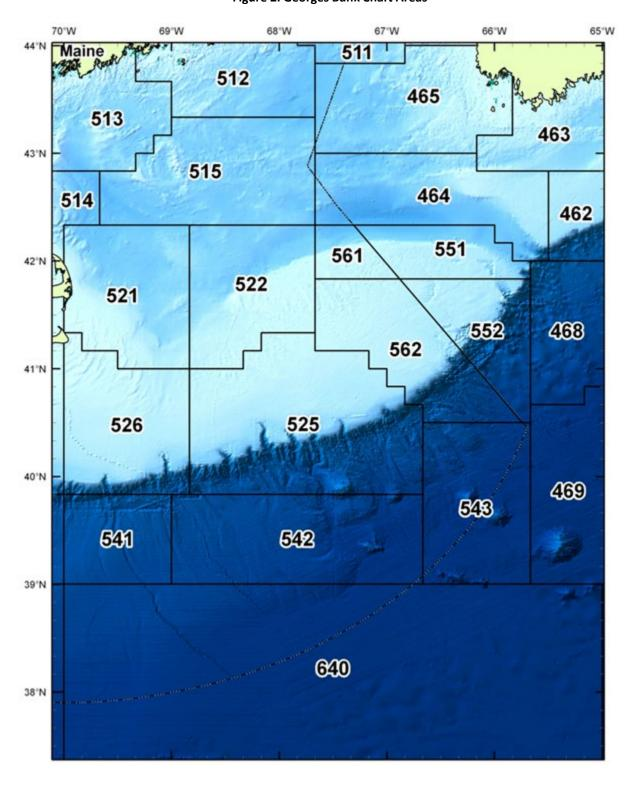


Figure 2: Georges Bank Chart Areas



**Figure 3: Southern New England Chart Areas** 

Last Modified on: 10/15/2021 Page 42 of 48

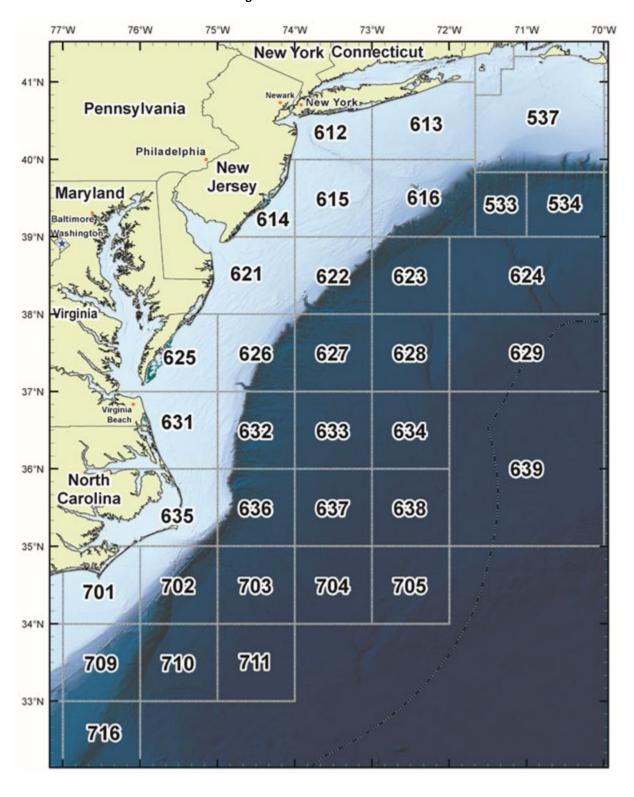


Figure 4: Mid-Atlantic Chart Areas

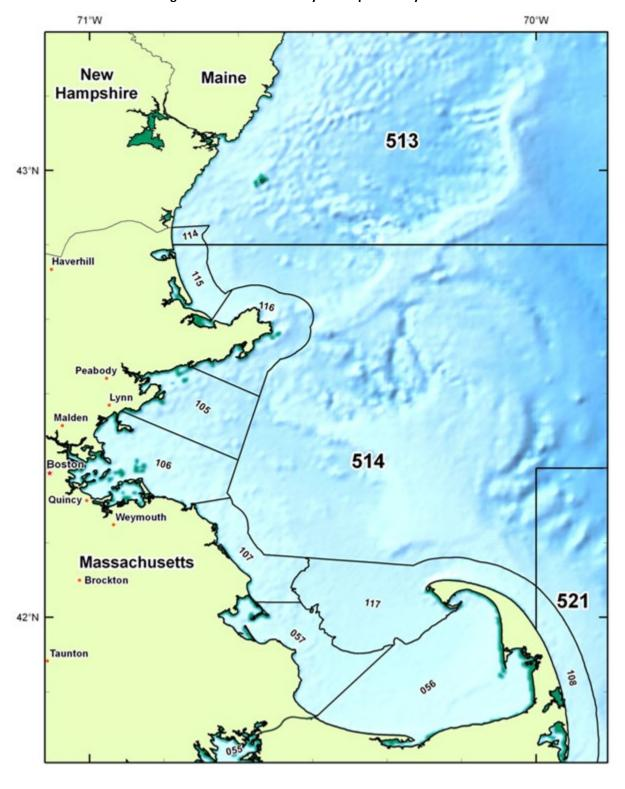


Figure 5: Massachusetts Bay and Cape Cod Bay Chart Areas

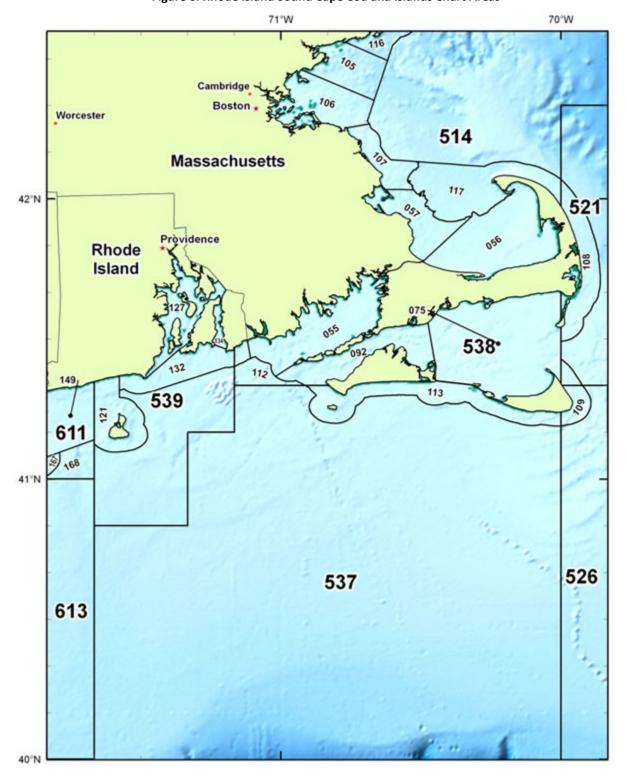


Figure 6: Rhode Island Sound Cape Cod and Islands Chart Areas



Figure 7: Long Island Sound and New York Chart Areas

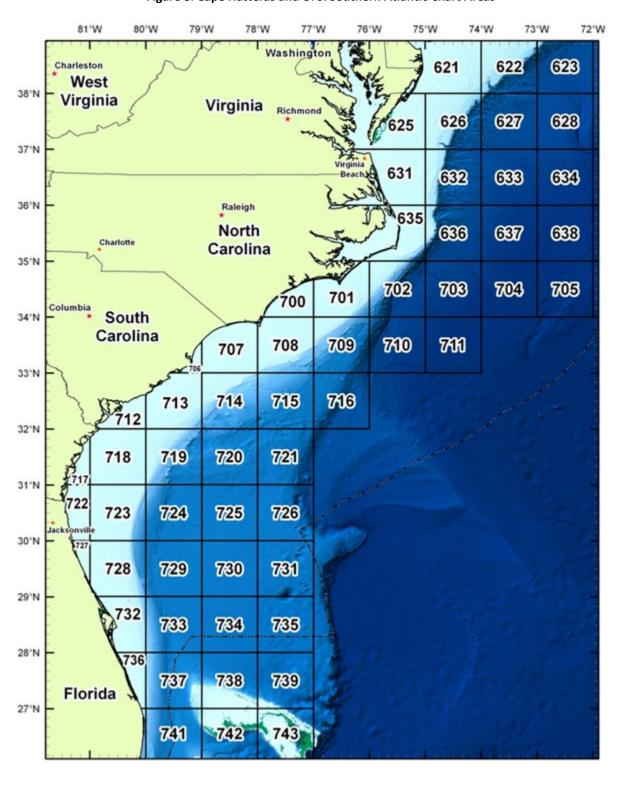


Figure 8: Cape Hatteras and U. S. Southern Atlantic Chart Areas



Last Modified on: 10/15/2021 Page 48 of 48