

Proposed Amendments to the North Atlantic Right Whale Vessel Speed Rule

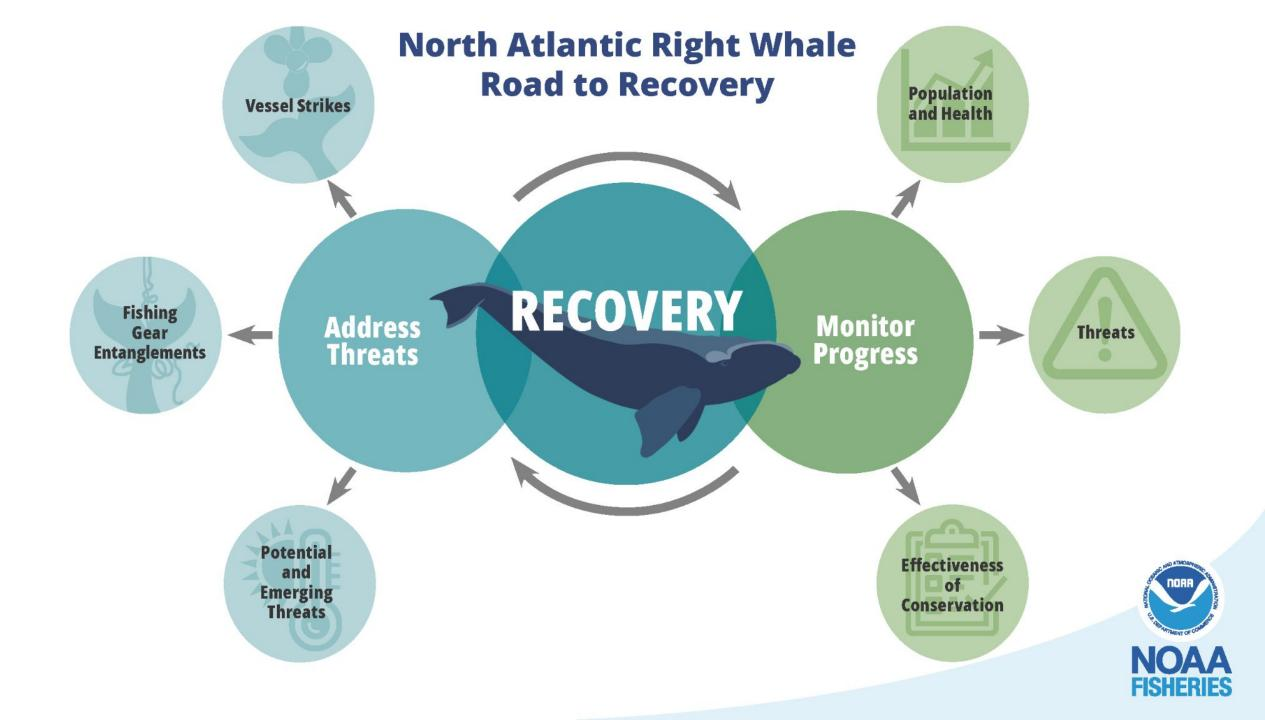


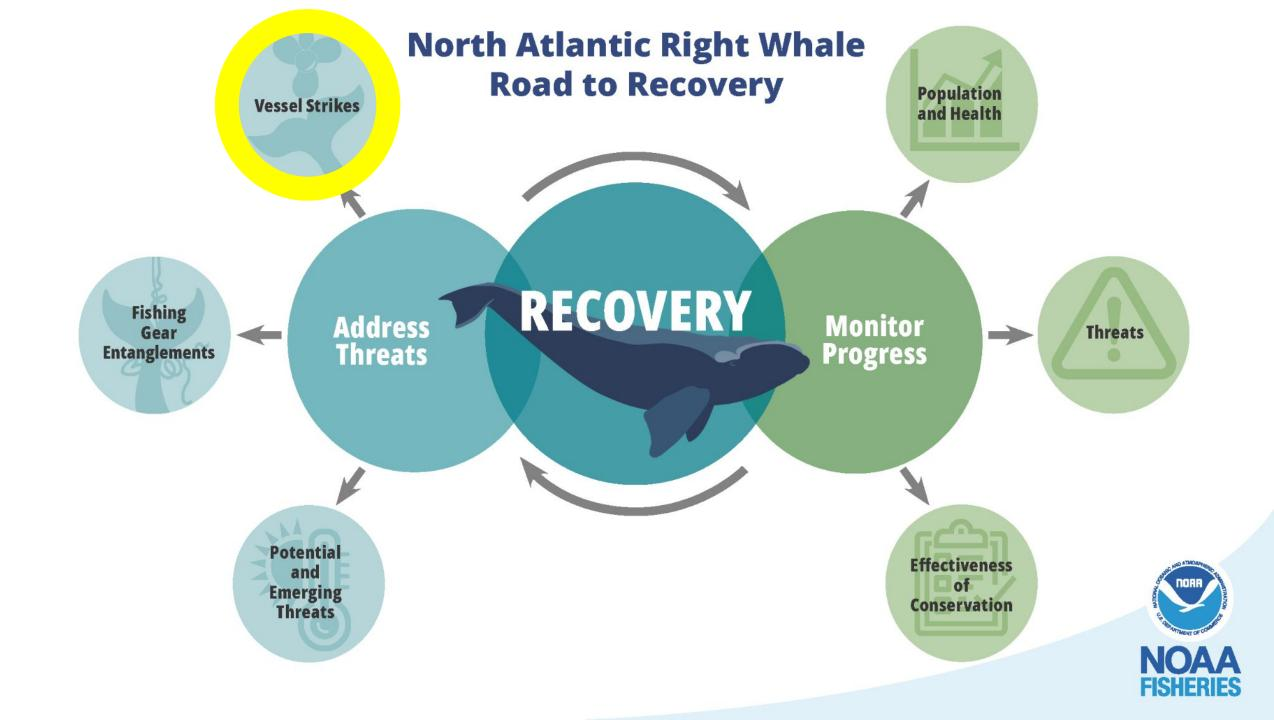
NOAA Fisheries Office of Protected Resources caroline.good@noaa.gov

Recorded on August 16, 2022

NORTH ATLANTIC RIGHT WHALE







North Atlantic Right Whale Habitat in U.S. Waters

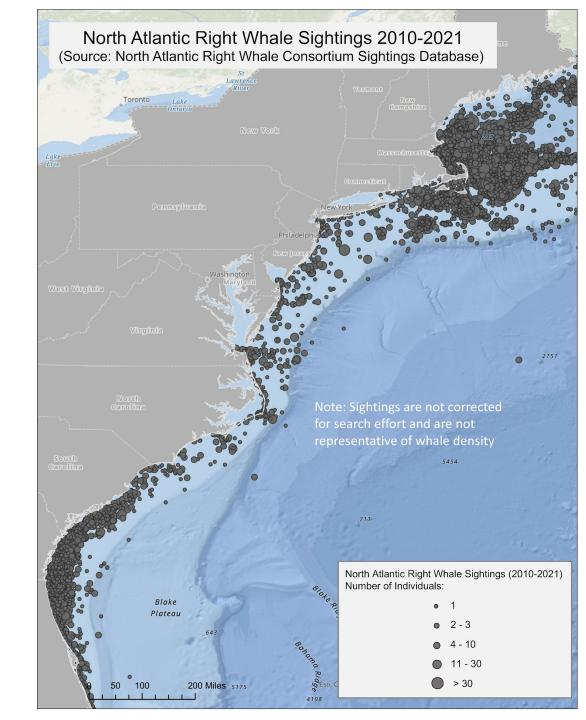
Right whales are present in U.S. waters year-round, but predominante during late fall through early summer.

Habitat -

- Greater Gulf of Maine Region foraging habitat
- Mid-Atlantic migratory and foraging habitat
- Southeast calving habitat

Right whales are highly vulnerable to vessel strikes -

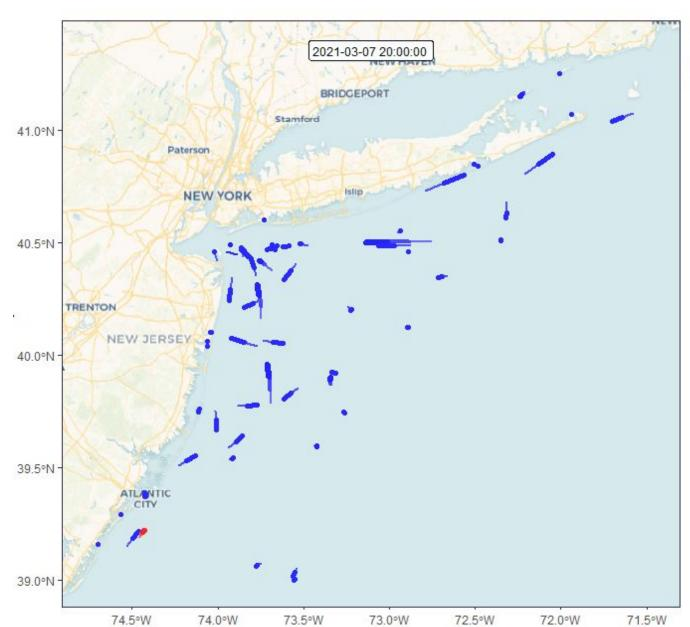
- coastal distribution
- frequency at near-surface depths (especially mother/calf pairs).



North Atlantic Right Whale Habitat in U.S. Waters

The East Coast is a highly urbanized environment with:

- extremely dense vessel traffic
- busy commercial ports
- extensive commercial and recreational vessel traffic



- Vessel traffic
- Right Whale (1-year old)







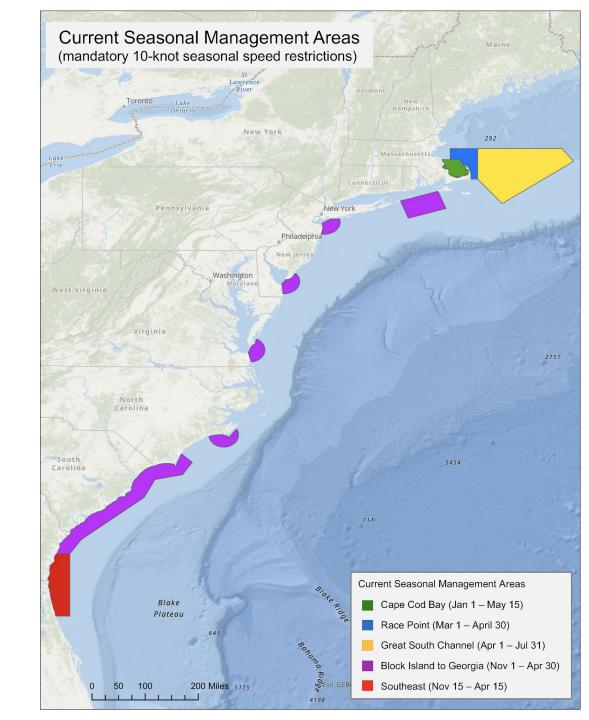
Current Vessel Speed Rule

Seasonal Management Areas (SMAs)

- Mandatory, 10-knot speed restrictions for most vessels ≥65 ft long in specified areas/times off the U.S. East Coast
- Certain vessel categories are exempt, including:
 - Military
 - Federally owned or operated
 - Search and rescue (actively engaged)
 - Enforcement (actively engaged)
- Safety deviation provision may exceed 10 knots if a vessel encounters conditions that severely impact maneuverability;

Dynamic Management Areas (DMAs) and Slow Zones

- NOAA Fisheries requests that all vessel transits at speeds 10 knots or less; DMAs/Slow Zones declared when right whales are detected visually or acoustically - outside active SMAs
- Vessel cooperation remains poor



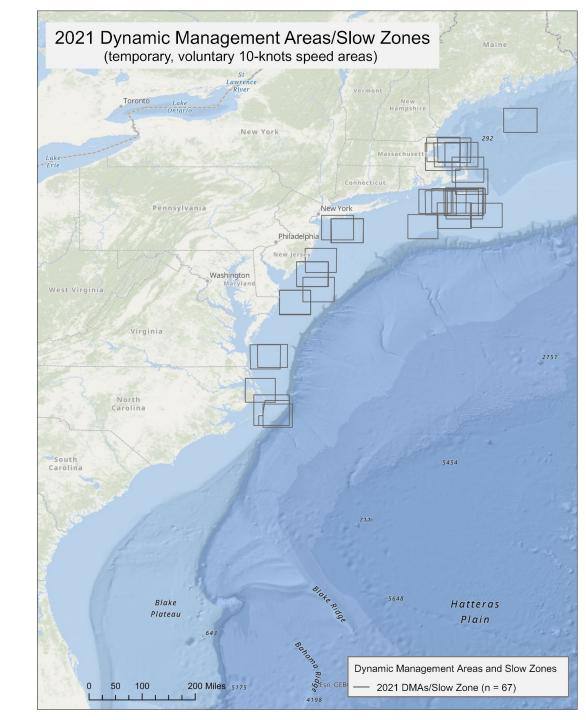
Current Vessel Speed Rule

Seasonal Management Areas (SMAs)

- Mandatory, 10-knot speed restrictions for most vessels ≥65 ft long in specified areas/times off the U.S. East Coast
- Certain vessel categories are exempt, including:
 - Military
 - Federally owned or operated
 - Search and rescue (actively engaged)
 - Enforcement (actively engaged)
- Safety deviation provision may exceed 10 knots if a vessel encounters conditions that severely impact maneuverability;

Dynamic Management Areas (DMAs) and Slow Zones

- NOAA Fisheries requests that all vessel transits at speeds 10 knots or less; DMAs/Slow Zones declared when right whales are detected visually or acoustically - outside active SMAs
- Vessel cooperation remains poor



Proposed Amendments to the North Atlantic Right Whale Vessel Speed Rule

NOAA Fisheries is proposing four categories of amendments to provide a substantial reduction in lethal vessel strike risk to right whales:

- Changes to spatial and temporal boundaries of Seasonal Management Areas (to be renamed Seasonal Speed Zones).
- 2) Addition of most vessels ≥ 35 ft and < 65 ft in length to the size class of vessel subject to regulation.
- 3) Creation of a mandatory Dynamic Speed Zone framework, to provide temporary speed restrictions in areas where right whales are detected outside Seasonal Speed Zones.
- 4) Updates to the safety deviation provision.

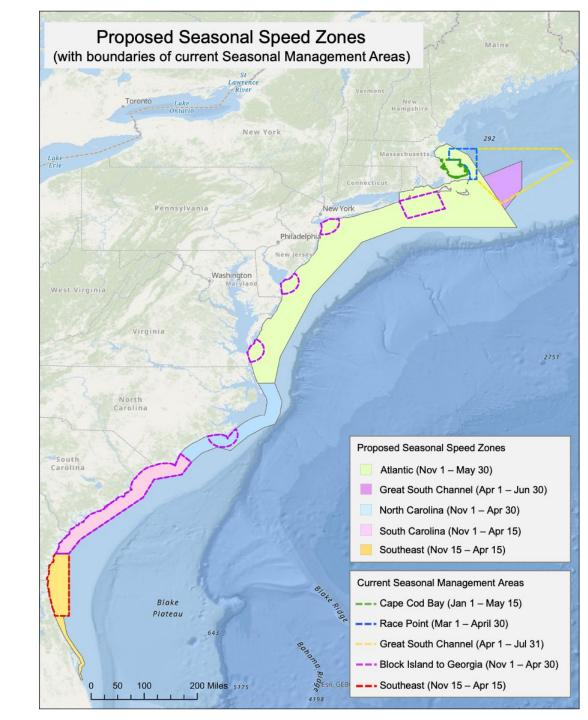


Two-year old North Atlantic right whale (#3508) with propeller cuts to the head. Photo credit: Florida Fish and Wildlife Conservation Commission; NOAA Permit #932-1489

Proposed Speed Rule Amendments: SSZs

Seasonal Speed Zones (SSZs)

- Modified distribution and habitat use since 2008 resulting in a misalignment between current protections and areas/times with elevated lethal strike risk
- Developed updated SSZ boundaries and timing informed by:
 - Coastwide vessel strike risk model using the latest data on right whale distribution and vessel traffic characteristics
 - NARW sightings and acoustic data
 - Limited data on vessel traffic 35-65 ft in length
- Also considered future wind energy development and possible US Coast Guard shipping safety fairways
- Proposed changes would approximately double the area under speed restriction along the coast
- Changes disproportionately impact the Northeast/Mid-Atlantic, where substantial strike risk remains unaddressed



Proposed Speed Rule Amendments: Adding Vessels ≥ 35 ft to < 65ft

Strike risk from vessels 35-65 ft in length remains an unregulated threat to right whales despite substantial evidence demonstrating the ongoing lethal risk. Vessels < 65 ft in length operating in U.S. waters have reported:

8 right whale strikes (6 lethal; 2 non-serious injuries)

6 undetermined large whale strikes (5 lethal) that may have involved right whales

In 7 of the 8 right whale strikes, vessel operators did not see the whale prior to impact

In some cases vessels sustained significant damage

Massachusetts already implements a 10-knot speed restriction for most vessels < 65 ft in Cape Cod Bay each March and April and Canada has a 10-knot speed limit in the Gulf of St. Lawrence for vessels 13 m (42.6 ft) or longer.

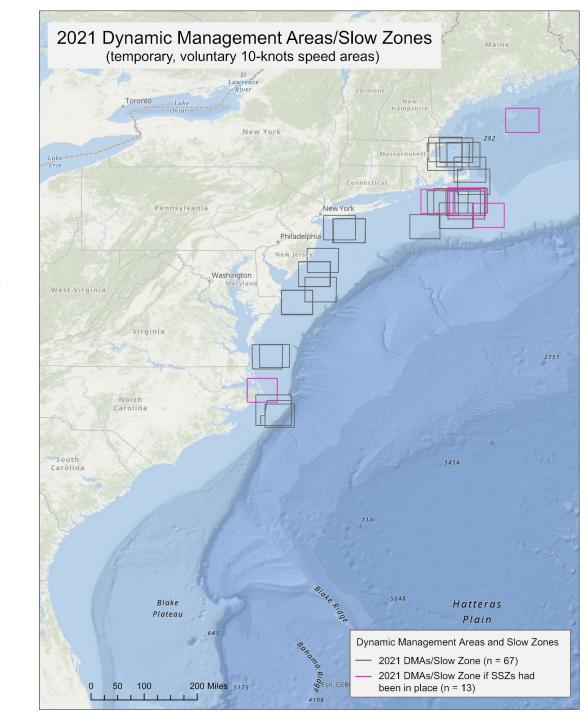


North Atlantic right whale calf killed by a vessel strike off St. Augustine, FL, February 2021. This was the first known calf of "Infinity" (#3230) who was also seriously injured in the same strike event. Photo Credit: FWC/Tucker Joenz; NMFS/NOAA permit 18786

Proposed Speed Rule Amendments: DSZs

Dynamic Speed Zones (DSZs)

- Mandatory DSZs are designed to protect right whales outside SSZs in discrete areas over a limited time period.
- DSZs would be triggered when NOAA Fisheries confirms visual or acoustic right whale detections outside active SSZs and determines there is a > 50% likelihood that the whales will remain within the zone.
- Once triggered, DSZs would be announced on the NOAA
 Fisheries website, USCG Broadcast Notices to Mariners, NWS
 Alerts, email lists and media/social media outlets.
- Most DSZs are expected to occur in the Mid-Atlantic and Northeast; fewer DSZs are expected to occur relative to current DMAs/Slow Zones
- DSZs would provide flexibility to address strike risk where needed without unduly burdening the regulated community.



Proposed Speed Rule Amendments: Safety Deviation Updates and Enforcement Considerations

Safety Deviation Provision

- 1) Expansion of the safety deviation provision to include emergency situations that present a threat to the health, safety, or life of a person;
- 2) Modification of the safety deviation reporting protocols to eliminate the vessel logbook entry in favor of a new requirement for vessels to submit an electronic report to NOAA Fisheries within 48 hours of employing the safety deviation detailing the circumstances and need for the deviation.
- 3) Inclusion of a new provision for vessels 35-65 ft allowing them to transit at speeds in excess of 10 knots within areas where a NWS Gale Warning, or other NWS Warning (e.g., Hurricane Warning) for wind speeds exceeding those that trigger a Gale Warning is in effect. No reporting of these speed deviations would be required; and

Enforcement

NOAA recognizes the need for enforcement planning in response to the proposed rule changes.

- Upgrading capabilities for tracking vessel speed at sea
- Initiating research of new vessel tracking technologies
- Investigating land based and aerial monitoring options

Started staff level discussions with US Coast Guard regarding possible modification of current AIS carriage requirements to include additional vessel types and sizes.

2022 Proposed Speed Rule Amendments: Economic Impacts

Estimated 15,899 vessels impacted

59% recreational/pleasure 22% ocean-going ships 19% commercial, industrial, other

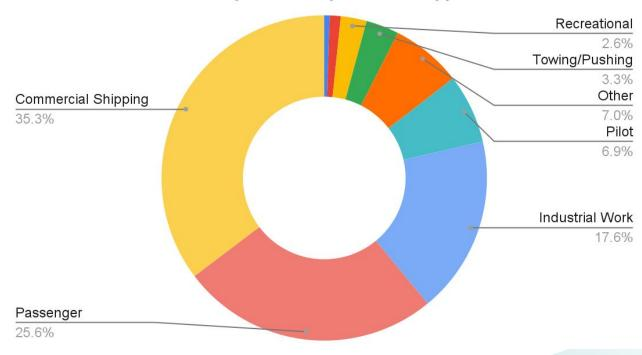


\$46 million/year

89% accrue to vessels in the NE/Mid-Atlantic (ME-NC) 11% of costs borne by SE (SC-FL)

- Number of affected vessels < 65 ft is likely substantially overestimated.
 - Many vessels < 65 ft in length do not carry AIS devices so we used USCG vessel registration data, and available AIS to estimate vessel activity
- Commercial ships would bear the majority of costs along with passenger/industrial work boats.
- NOAA Fisheries expects certain vessel types (i.e. commercial fishing and sailing vessels) would be less impacted because the majority transit at speeds less than 10 knots;

Total Estimated Yearly Costs by Vessel Type



2022 Proposed Speed Rule Amendments: Next Steps

- Aim to finalize changes to the mandatory speed rule in time to provide much needed protections to the right whale population during the 2022-2023 calving season.
- Plan to work closely with the maritime community to minimize burdens on regulated vessels while providing essential vessel strike risk reduction
- Remain open to future technologies for avoiding strike events
- Status of the right whale population warrants substantial action to reduce lethal vessel strikes



Right whale #4540 with fresh propeller cuts as a calf off Georgia, 2013. Photos by Clearwater Marine Aquarium Research Institute, taken under NOAA permit #15488.